From: s.78B(2)

Sent: Fri, 16 Jun 2023 16:09:41 +1000

To: EMR CLR Registry
Subject: 7 Chapple Lane Gympie

Attachments: Environmental Register 7 Chapple Lane Gympie.pdf

Categories: Additional Info

Caution: this message came from outside of the organisation.

You have not previously corresponded with this sender. Be careful clicking any link or attachment.

Good Afternoon,

I'm doing due diligence on the above property for potential purchase.

I have received the attached report from your department and would like to clarify the following:

- Does the property require any mandatory clean up being on the register?
- If so, what is required?
- Does the Environmental Registration have any limitations for use of the property?

Is there a contact person I could contact?

Many thanks

s.78B(2)

RADDA Consulting Pty Ltd PO Box 1151 Maroochydore 4558 QLD

Ph:

s.78B(2)

EH Report : ESINV01

Contaminated Lands Unit Invalid Parcels Report Printed: 13 DEC 1995 10:32

Page :

LOT

PLAN

LA CODE SITE ID

PCL STATUS

s.73 Irrelevant information

s.73 Irrelevant information

Published of Pill Actions 1 MHL4326 MPH 5928143





COOLOOLA SHIRE COUNCIL

242 MARY STREET, (PO BOX 155),

GYMPIE Q 4570. FAX: (07) 5482 4140

E-mail: cooloola@tpgi.com.au

CONTACT:

DEPT NO:

Health & Community Service Department (07) 5483 0611

Our Ref:

WG94/00081 JMM:JW001466

Your Ref:

900831

12 July 1999

79 10527

Department of Environment PO Box 155 BRISBANE ALBERT STREET QLD 4002

ATTENTION: Kerry Altoft

Dear Sir/Madam

Department of Environment

14 JUL 209

QUEENSLAND

RE: REVIEW OF SITES FOR FUEL OR OIL STORAGE

I refer to your letter dated 17 September 1998 requesting further information on sites used for the above purpose.

Please find enclosed information as requested.

s.73 Irrelevant information

s.73 Irrelevant information

Should you wish to discuss the matter further, please contact Council's Environmental Health Officer, Mr John MacPherson on (07) 5483 0614.

Yours faithfully,

sch4p4(6) Personal information

on the schoole:
OK = varid nothing activity, 30

update Comments follow

· (3)=quary on idicated

· delete , as isdicated

sch4p4(6) Personal information

C. MANSON

ACTING CHIEF EXECUTIVE OFFICER

Enc.

SITE ID	SITE NAME AND ADDRESS	LOT	PLAN	Q1. Type of Flammable or combustible liquid? e.g. Diesel and petrol, Oil, Kero etc. (state all types - where possible) Q2. Type of storage? e.g. Underground, Aboveground, 25 lit Drums or 44 gallon Drums.
				Q3. Quantity stored in each unit ? i.e. 2000 lit
				305111
				Oiso,
				on DE Act. 2009
			~	s.73 Irrelevant information
			Jolish	s.73 Irrelevant information

18/09/98

Page 1

Department of Environment and Heritage. KAA

22-409

File A

Page 4 of 31

NOTIFIABLE A	CTIVITY	- EMR F	JEL STORAGE SITES - COOLOOLA SHIRE COUNCIL (502)
SITE NAME AND ADDRESS	LOT	PLAN	Q1. Type of Flammable or combustible liquid? e.g Diesel and petrol, Oil, Kero etc. (state all types - where possible) Q2. Type of storage? e.g. Underground, Aboveground, 25 lit Drums or 44 gallon Drums. Q3. Quantity stored in each unit? i.e. 2000 lit

s.73 Irrelevant information

18/09/98

Page 2

Department of Environment and Heritage. KAA

22-409

SITE ID

File A

Page 5 of 31

	NOTIFIABLE A	CTIVITY .		JEL STORAGE SITES - COOLOOLA SHIRE COUNCIL (502)
SITE ID	SITE NAME AND ADDRESS	LOT	PLAN	Q1. Type of Flammable or combustible liquid? e.g Diesel and petrol, Oil, Kero etc. (state all types - where possible) Q2. Type of storage? e.g. Underground, Aboveground, 25 lit Drums or 44 gallon Drums. Q3. Quantity stored in each unit? i.e. 2000 lit

s.73 Irrelevant information

Department of Environment and Heritage. KAA

SITE ID	SITE NAME AND ADDRESS	LOT	PLAN	Q1. Type of Flammable or combustible liquid? e.g. Diesel and petrol, Oil, Kero etc. (state all types - where possible) Q2. Type of storage? e.g. Underground, Aboveground, 25 lit Drums or 44 gallor Drums.
				Q3. Quantity stored in each unit ? i.e. 2000 lit
		R	dishe	s.73 trelevant information

SITE ID	SITE NAME AND ADDRESS	LOT	PLAN	Q1. Type of Flammable or combustible liquid? e.g Diesel and petrol, Oil, Kero etc. (state all types - where possible) Q2. Type of storage? e.g. Underground, Aboveground, 25 lit Drums or 44 gallo Drums. Q3. Quantity stored in each unit? i.e. 2000 lit
				on DESIDOS IIIOS ON DESIDOS ON RESIDOS ON RE
		Right	olishe	s.73 Irrelevant information

				JEL STORAGE SITES - COOLOOLA SHIRE COUNCIL (502) Q1. Type of Flammable or combustible liquid? e.g Diesel and petrol, Oil, Kero
SITE ID	SITE NAME AND ADDRESS	LOT	PLAN	etc. (state all types - where possible) Q2. Type of storage? e.g. Underground, Aboveground, 25 lit Drums or 44 gallon Drums. Q3. Quantity stored in each unit ? i.e. 2000 lit
				s.73 Irrelevant information
		Right	olishe	

SITE ID	SITE NAME AND ADDRESS	LOT	PLAN	Q1. Type of Flammable or combustible liquid? e.g Diesel and petrol, Oil, Kero etc. (state all types - where possible) Q2. Type of storage? e.g. Underground, Aboveground, 25 lit Drums or 44 gallo Drums.
				Q3. Quantity stored in each unit ? i.e. 2000 lit
		R	dishe	s,73 Irrelevant information

NOTIFIABLE ACTIVITY - EMR FUEL STORAGE SITES - COOLOOLA SHIRE COUNCIL (502)

s.73 Irrelevant information

0101	FORMER FUEL STORAGE GYMPIE	1	MPH5928	1. PETROL 2. UNDERGROUND VOK
	7 CHAPPLE LANE GYMPIE			3. 2, 3cc sch4p4(6) Personal information

s.73 Irrelevant information

18/09/98

22-409

Page 8

File A

Department of Environment and Heritage. KAA

Page 11 of 31

NOTIFIABLE ACTIVITY - EMR FUEL STORAGE SITES - COOLOOLA SHIRE COUNCIL (502) Q1. Type of Flammable or combustible liquid? e.g Diesel and petrol, Oil, Kero SITE NAME AND LOT PLAN etc. (state all types - where possible) SITE ID **ADDRESS** Q2. Type of storage? e.g. Underground, Aboveground, 25 lit Drums or 44 gallon Drums. Q3. Quantity stored in each unit ? i.e. 2000 lit

s.73 Irrelevant information

18/09/98 22-409

Page 9

Department of Environment and Heritage. KAA

s.73 Irrelevant information

	NOTIFIABLE A	CTIVITY .	EMR FL	JEL STORAGE SITES - COOLOOLA SHIRE COUNCIL (502)
SITE ID	SITE NAME AND ADDRESS	LOT	PLAN	Q1. Type of Flammable or combustible liquid? e.g Diesel and petrol, Oil, Kero etc. (state all types - where possible) Q2. Type of storage? e.g. Underground, Aboveground, 25 lit Drums or 44 gallot Drums. Q3. Quantity stored in each unit? i.e. 2000 lit

18/09/98 22-409

Page 10

File A

Department of Environment and Heritage. KAA s.73 Irrelevant informat

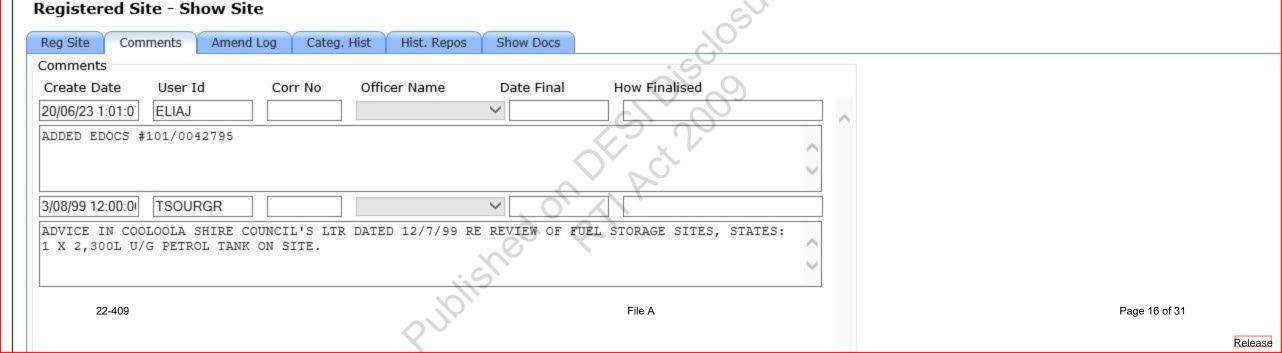
Page 13 of 31

s.73 Irrelevant information

Q3. Quantity stored in each unit ? i.e. 2000 lit	SITE ID	SITE NAME AND ADDRESS	LOT	PLAN	Q1. Type of Flammable or combustible liquid? e.g Diesel and petrol, Oil, Kero etc. (state all types - where possible) Q2. Type of storage? e.g. Underground, Aboveground, 25 lit Drums or 44 gallo Drums.

SITE ID	SITE NAME AND ADDRESS	LOT	PLAN	Q1. Type of Flammable or combustible liquid? e.g Diesel and petrol, Oil, Kero etc. (state all types - where possible) Q2. Type of storage? e.g. Underground, Aboveground, 25 lit Drums or 44 gallo Drums. Q3. Quantity stored in each unit? i.e. 2000 lit
			Jolish	s.73 Irrelevant information

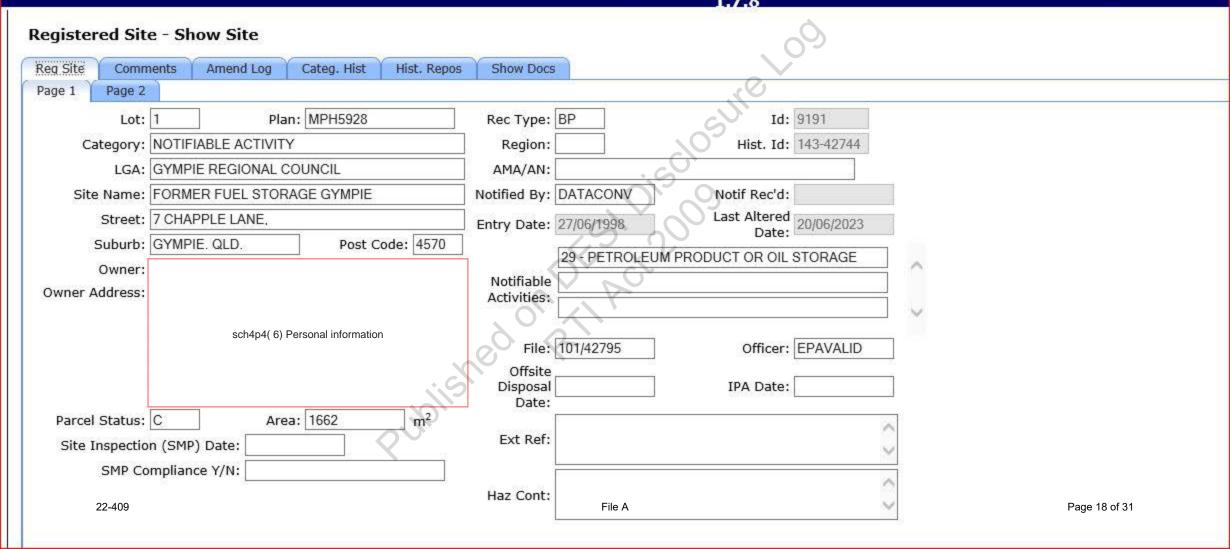
EMR/CLR Environmental Management Register and Contaminated Land Register 1.7.8



EMR/CLR Environmental Management Register and Contaminated Land Register

Registered Site - Show Site Reg Site Show Docs Comments Amend Log Categ. Hist Hist, Repos Category: PRO Plan: MPH5928 CSR Cont Site ID: 143-42744 Lot: 1 Local Authority: GYMPIE CITY Entry Date: 17/05/1994 Site Name: FORMER FUEL STORAGE GYMPIE MR Alter Date: 14/03/1996 Location Street: 7 CHAPPLE LANE. FUEL STORAGE Prescribed Purpose Post Code: 4570 Location Suburb: GYMPIE. QLD. Owner Address: Officer: NIL Contsite File: 0 Current Use: 11 Past Use: 3517 sch4p4(6) Personal information DNR Parcel Status: C Contaminant: UNK Prev Lot No: 1 Prev Plan No: MHL4326 Zoning: Area: 1662 UXO Region: Cont Grid Water: U ISITE FORMERLY OCCUPIED BY WARHURSTS TRUCT DEPOT.SITE ADJOINS BERGLIND.FUEL STORAGE INSTALLATION NOW DISUSED.PAST USE:011/324/3516 ASSESSMENT NUMBER:2324-0-5.//ORIGINALLY Comments: ENTERED AS L1/MHL4326.CORRECT RPD FROM CISP AND IVAS, CONFIRMED IN FAX FROM COUNCIL RATES DEPT ON 11/3/96.AMENDED P/P FROM 3516.14/3/96 PAG.// Rec Status: Deleted Reason: Deleted 22400e: Page 17 of 31 File A

EMR/CLR Environmental Management Register and Contaminated Land Register



From: sch4p4(6) Personal information

Sent: Wed, 29 Mar 2023 16:50:11 +1100

To: **EMR CLR Registry**

Subject: EMR register listing history request

Attachments: InfoTrack QLD Contaminated Land Register - DES Contaminated Land Search

(Charged per Lot) - 1 CPMPH5928 (1).pdf Additional Info **Categories:**

Caution: this message came from outside of the organisation.

You have not previously corresponded with this sender. Be careful clicking any link or attachment.

Dear EMR, I just spoke to you by phone and you mentioned I attached the search which identifies 7 Chapple Lane on the EMR register. As discussed, would be able to tell me when the site was put onto the EMR register and by whom, any other information surrounding that fact NIDIISHED OF PHARMAN please that would be very helpful.

Thank you so much regards p4(6) Personal information



Department of Environment and Science (DES)
ABN 46 640 294 485
400 George St Brisbane, Queensland 4000
GPO Box 2454, Brisbane QLD 4001, AUSTRALIA
www.des.qld.gov.au

SEARCH RESPONSE

ENVIRONMENTAL MANAGEMENT REGISTER (EMR) CONTAMINATED LAND REGISTER (CLR)

sch4p4(6) Personal information

Transaction ID: 50849032 EMR Site Id: 9191 30 March 2023

Client Reference: Cheque Number:

This response relates to a search request received for the site:

Lot: 1 Plan: MPH5928

EMR RESULT

The above site IS included on the Environmental Management Register.

Lot: 1 Plan: MPH5928 Address: 7 CHAPPLE LANE,

GYMPIE. QLD. 4570

The site has been subject to the following Notifiable Activity or Hazardous Contaminant.

PETROLEUM PRODUCT OR OIL STORAGE - storing petroleum products or oil -

- (a) in underground tanks with more than 200L capacity; or
- (b) in above ground tanks with -
- (i) for petroleum products or oil in class 3 in packaging groups 1 and 2 of the dangerous goods code more than 2, 500L capacity; or
- (ii) for petroleum products or oil in class 3 in packaging groups 3 of the dangerous goods code more than 5, 000L capacity; or
- (iii) for petroleum products that are combustible liquids in class C1 or C2 in Australian Standard AS1940, 'The storage and handling of flammable and combustible liquids' published by Standards Australia more than 25, 000L capacity.

CLR RESULT

The above site is NOT included on the Contaminated Land Register.

ADDITIONAL ADVICE

All search responses include particulars of land listed in the EMR/CLR when the search was generated. The EMR/CLR does NOT include:-

- 1. land which is contaminated land (or a complete list of contamination) if DES has not been notified
- 2. land on which a notifiable activity is being or has been undertaken (or a complete list of activities) if DES has not been notified

If you have any queries in relation to this search please email emr.clr.registry@des.qld.gov.au

Administering Authority





Department of Environment and Science (DES)
ABN 46 640 294 485
400 George St Brisbane, Queensland 4000
GPO Box 2454, Brisbane QLD 4001, AUSTRALIA
www.des.qld.gov.au

SEARCH RESPONSE

ENVIRONMENTAL MANAGEMENT REGISTER (EMR) CONTAMINATED LAND REGISTER (CLR)

InfoTrack Pty Ltd PO BOX 10134 Adelaide Street Brisbane QLD 4000

Transaction ID: 50848359 EMR Site Id: 9191 28 March 2023

Client Reference: Cheque Number:

This response relates to a search request received for the site:

Lot: 1 Plan: MPH5928

EMR RESULT

The above site IS included on the Environmental Management Register.

Lot: 1 Plan: MPH5928 Address: 7 CHAPPLE LANE,

GYMPIE. QLD. 4570

The site has been subject to the following Notifiable Activity or Hazardous Contaminant.

PETROLEUM PRODUCT OR OIL STORAGE - storing petroleum products or oil -

- (a) in underground tanks with more than 200L capacity; or
- (b) in above ground tanks with -
- (i) for petroleum products or oil in class 3 in packaging groups 1 and 2 of the dangerous goods code more than 2, 500L capacity; or
- (ii) for petroleum products or oil in class 3 in packaging groups 3 of the dangerous goods code more than 5, 000L capacity; or
- (iii) for petroleum products that are combustible liquids in class C1 or C2 in Australian Standard AS1940, 'The storage and handling of flammable and combustible liquids' published by Standards Australia more than 25, 000L capacity.

CLR RESULT

The above site is NOT included on the Contaminated Land Register.

ADDITIONAL ADVICE

All search responses include particulars of land listed in the EMR/CLR when the search was generated. The EMR/CLR does NOT include:-

- 1. land which is contaminated land (or a complete list of contamination) if DES has not been notified
- 2. land on which a notifiable activity is being or has been undertaken (or a complete list of activities) if DES has not been notified

If you have any queries in relation to this search please email emr.clr.registry@des.qld.gov.au

Administering Authority



From: EMR CLR Registry

Sent: Mon, 19 Jun 2023 00:07:10 +0000

To: s.78B(2)
Cc: EMR CLR Registry

Subject: RE: 7 Chapple Lane Gympie

Good morning s.78B(2)

I can confirm the original notification was from the Council and Lot 1 MPH5928 and was originally listed on the Environmental Management Register (EMR) for Prescribed Purpose – *Fuel Storage* which is now known as notifiable activity *29 – Petroleum product or oil storage* and entered on the register on 17/05/1994.

Land is listed on the EMR if certain types of activities (known as notifiable activities) **have been**, or **are being**, carried out on the land, or if the land is contaminated land. Contaminated land is land which is affected by a hazardous contaminant.

When land is listed on the EMR for a notifiable activity, it is an indication that the land is likely to be contaminated but it does not mean it needs to be cleaned up or is not suitable for its current land use. This will depend on the nature, extent and risks of any contamination on the land, which can be determined by engaging a suitably qualified person to carry out a site investigation.

To release further information or documentation you can action a Right to Information(https://www.rti.qld.gov.au/). We can't guarantee the quality and/or quantity of historical information stored.

Kind regards



Jackie Elia

Customer Service Officer - Registry

Waste and Enforcement Services | Contaminated Land Assessment

Department of Environment and Science

GPO Box 2454, Brisbane QLD 4001



From: s.78B(2) @radda.net.au>

Sent: Friday, June 16, 2023 4:10 PM

To: EMR CLR Registry

Subject: 7 Chapple Lane Gympie

Caution: this message came from outside of the organisation.

You have not previously corresponded with this sender. Be careful clicking any link or attachment.

Good Afternoon,

I'm doing due diligence on the above property for potential purchase.

I have received the attached report from your department and would like to clarify the following:

- Does the property require any mandatory clean up being on the register?
- If so, what is required?
- Does the Environmental Registration have any limitations for use of the property?

INDERSTONS OF Is there a contact person I could contact?

Many thanks

s.78B(2)

RADDA Consulting Pty Ltd PO Box 1151 Maroochydore 4558 QLD Ph: s.78B(2)

From: EMR CLR Registry

Sent: Wed, 29 Mar 2023 22:42:44 +0000

To: sch4p4(6) Personal information
Cc: EMR CLR Registry

Subject: RE: EMR register listing history request

Good monthings) Personal information

I can confirm the original notification was from the Council and Lot 1 MPH5928 was originally listed on the Environmental Management Register (EMR) for Prescribed Purpose – *Fuel storage* which is now known as notifiable activity *29 – Petroleum product or oil storage* and entered on the register on 17/05/1994.

Land is listed on the EMR if certain types of activities (known as notifiable activities) **have been**, or **are being**, carried out on the land, or if the land is contaminated land. Contaminated land is land which is affected by a hazardous contaminant.

When land is listed on the EMR for a notifiable activity, it is an indication that the land is likely to be contaminated but it does not mean it needs to be cleaned up or is not suitable for its current land use. This will depend on the nature, extent and risks of any contamination on the land, which can be determined by engaging a suitably qualified person to carry out a site investigation.

To release further information or documentation you can action a Right to Information(https://www.rti.qld.gov.au/). We can't guarantee the quality and/or quantity of historical information stored.

Kind regards



Jackie Elia

Customer Service Officer - Registry

Waste and Enforcement Services | Contaminated Land Assessment Department of Environment and Science

GPO Box 2454, Brisbane QLD 4001

From: sch4p4(6) Personal information @gmail.com>

Sent: Wednesday, 29 March 2023 3:50 PM

To: EMR CLR Registry

Subject: EMR register listing history request

Caution: this message came from outside of the organisation.

You have not previously corresponded with this sender. Be careful clicking any link or attachment.

Dear EMR, I just spoke to you by phone and you mentioned I attached the search which identifies 7 Chapple Lane on the EMR register. As discussed, would be able to tell me when the site was put onto the EMR register and by whom, any other information surrounding that fact please that would be very helpful.

Published on RTI Act 2009

From: EMR CLR Registry

Sent: Wed, 29 Mar 2023 22:42:44 +0000

To: sch4p4(6) Personal information
Cc: EMR CLR Registry

Subject: RE: EMR register listing history request

Good maning Personal information

I can confirm the original notification was from the Council and Lot 1 MPH5928 was originally listed on the Environmental Management Register (EMR) for Prescribed Purpose – *Fuel storage* which is now known as notifiable activity *29 – Petroleum product or oil storage* and entered on the register on 17/05/1994.

Land is listed on the EMR if certain types of activities (known as notifiable activities) **have been**, or **are being**, carried out on the land, or if the land is contaminated land. Contaminated land is land which is affected by a hazardous contaminant.

When land is listed on the EMR for a notifiable activity, it is an indication that the land is likely to be contaminated but it does not mean it needs to be cleaned up or is not suitable for its current land use. This will depend on the nature, extent and risks of any contamination on the land, which can be determined by engaging a suitably qualified person to carry out a site investigation.

To release further information or documentation you can action a Right to Information(https://www.rti.qld.gov.au/). We can't guarantee the quality and/or quantity of historical information stored.

Kind regards



Jackie Elia

Customer Service Officer - Registry

Waste and Enforcement Services | Contaminated Land Assessment

Department of Environment and Science

GPO Box 2454, Brisbane QLD 4001

From sch4p4(6) Personal information @gmail.com>

Sent: Wednesday, 29 March 2023 3:50 PM

To: EMR CLR Registry

Subject: EMR register listing history request

Caution: this message came from outside of the organisation.

You have not previously corresponded with this sender. Be careful clicking any link or attachment.

Dear EMR, I just spoke to you by phone and you mentioned I attached the search which identifies 7 Chapple Lane on the EMR register. As discussed, would be able to tell me when the site was put onto the EMR register and by whom, any other information surrounding that fact please that would be very helpful.

Published of Ratin Action 9

From: sch4p4(6) Personal information

Sent: Fri, 31 Mar 2023 11:50:21 +1100

To: EMR CLR Registry

Subject: Re: EMR register listing history request

Caution: this message came from outside of the organisation.

You have not previously corresponded with this sender. Be careful clicking any link or attachment.

Hi Jackie, thank you for that information.

Best Regards 6) Personal information

On Thu, Mar 30, 2023 at 9:42 AM EMR CLR Registry < <u>EMR.CLR.Registry@des.qld.gov.au</u>> wrote:

Good morning 6) Personal information

I can confirm the original notification was from the Council and Lot 1 MPH5928 was originally listed on the Environmental Management Register (EMR) for Prescribed Purpose – *Fuel storage* which is now known as notifiable activity 29 – *Petroleum product or oil storage* and entered on the register on 17/05/1994.

Land is listed on the EMR if certain types of activities (known as notifiable activities) **have been**, or **are being**, carried out on the land, or if the land is contaminated land. Contaminated land is land which is affected by a hazardous contaminant.

When land is listed on the EMR for a notifiable activity, it is an indication that the land is likely to be contaminated but it does not mean it needs to be cleaned up or is not suitable for its current land use. This will depend on the nature, extent and risks of any contamination on the land, which can be determined by engaging a suitably qualified person to carry out a site investigation.

To release further information or documentation you can action a Right to Information(https://www.rti.qld.gov.au/). We can't guarantee the quality and/or quantity of historical information stored.

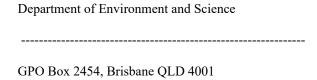
Kind regards



Jackie Elia

Customer Service Officer - Registry

Waste and Enforcement Services | Contaminated Land Assessment



From: sch4p4(6) Personal information gmail.com>

Sent: Wednesday, 29 March 2023 3:50 PM

To: EMR CLR Registry

Subject: EMR register listing history request

Dear EMR, I just spoke to you by phone and you mentioned I attached the search which identifies 7 Chapple Lane on the EMR register. As discussed, would be able to tell me when the site was put onto the EMR register and by whom, any other information surrounding that fact please that would be very helpful.

Thank you so much regards p4(6) Personal information

The information in this email together with any attachments is intended only for the person or entity to which it is addressed and may contain confidential and/or privileged material. There is no waiver of any confidentiality/privilege by your inadvertent receipt of this material. Any form of review, disclosure, modification, distribution and/or publication of this email message is prohibited, unless as a necessary part of Departmental business. If you have received this message in error, you are asked to inform the sender as quickly as possible and delete this message and any copies of this message from your computer and/or your computer system network.
